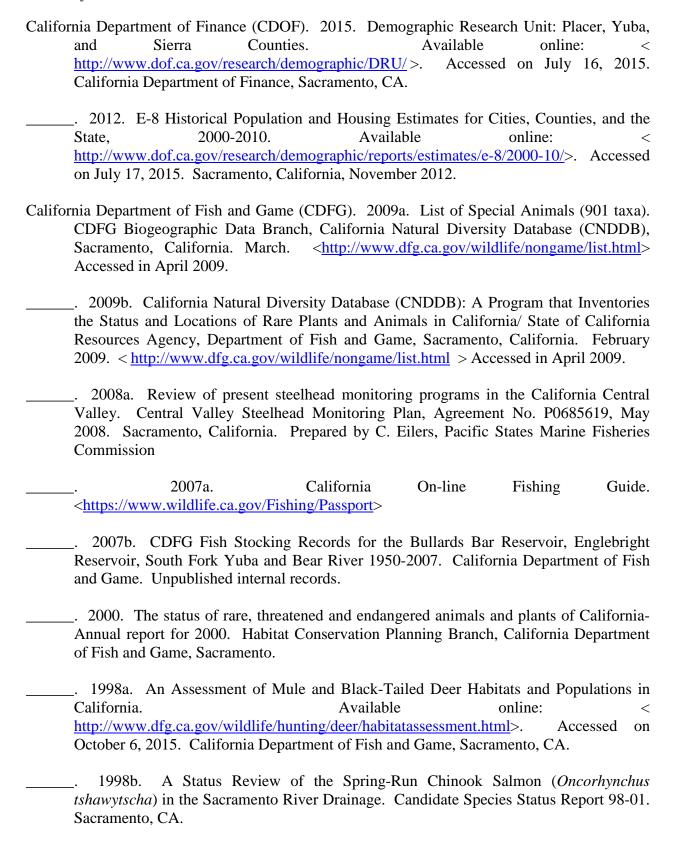
SECTION 5

REFERENCES CITED

- Allen, M.F. and T. Tennant. 2000. Evaluation of Critical Habitat for the California red-legged frog. Available online: < http://www.ycwa-relicensing.com/Technical%20References/03%20-%20Aquatic%20Resources/Amphibians%20and%20Reptiles/Allen%20and%20Tennent%202000%20CRLF.pdf>. Accessed: August 17, 2015. Riverside, CA.
- Alpers, C.N., A.R. Stewart, M.K. Saiki, M.C. Marvin-DiPasquale, B.R. Topping, K.M. Rider, S.K. Gallanthine, C.A. Kester, R.O. Rye, R.C. Antweiler, and J.F. De Wild. 2008. Environmental factors affecting mercury in Camp Far West Reservoir, California. 2001–03: U.S. Geological Survey Scientific Investigations Report 2006-5008. 358 p.
- Alpers, C.N., M.P. Hunerlach, J.T. May, R.L. Hothem, H.E. Taylor, R.C. Antweiler, J.F. DeWild, and D.A. Lawler. 2005. Geochemical characterization of water, sediment, and biota affected by mercury contamination and acidic drainage from historical gold mining, Greenhorn Creek, Nevada County, California. 1999/2001: U.S. Geological Survey Scientific Investigation Report 2004-5251, 278p. URL: http://pubs.usgs.gov/fs/2005/3014/>.
- Angel, M. 1882. History of Placer County. Thompson and West. Oakland.
- Armstrong, F.A.J. 1979. Effects of mercury compounds on fish. Pages 657-670 in J.O. Nriagu (ed.). The biogeochemistry of mercury in the environment. Elsevier/North-Holland Biomedical Press, New York.
- Arnold, J.E. and M.R. Walsh. 2010. California's Ancient Past: From the Pacific to the Range of Light. Society for American Archaeology, Washington DC.
- Ashton, D.T., A.J. Lind and K.E. Schlock. 1998. Foothill yellow-legged frog (*Rana boylii*) natural history. U.S.D.A. Forest Service, Pacific Southwest Research Station, Redwood Sciences Laboratory. Arcata, California.
- Ataman, K. 1999. Post modern Martis: New archaeological investigations in Martis Valley. Cultural report submitted to the USACE and the California Department of Transportation. Prepared by Summit EnviroSolutions, Reno, NV. Nevada and Pacific Legacy, Inc. Cameron Park, CA.
- Aubury, L.E. 1908. The Copper Resources of California. Bulletin No. 50 California State Mining Bureau. Sacramento, California.
- Bailey, R. 2003. Streams of Western Place County: Aquatic Habitat and Biological Resources Literature Review. Prepared for: Sierra Business Council. December 2003.

- Baldwin, B.G., D.H. Goldman, D.J. Keil, R. Patterson, T.J. Rosatti, and D.H. Wilken, editors. 2012. The Jepson Manual: vascular plants of California, second edition. University of California Press, Berkeley.
- Barnhart, R.A. 1991. Steelhead (*Oncorhynchus mykiss*). Pages 324-336 in J. Stolz and J. Schnell, editor. Trout. Stackpole Books, Harrisburg, Pennsylvania.
- Barry, S.J. and G.M. Fellers. 2013. History and status of the California red-legged frog (*Rana draytonii*) in the Sierra Nevada, California, USA. Herpetological Conservation and Biology 8(2): 456-502.
- Baumgart, D. 2002. Pressure Builds to End Hydraulic Gold Mining. Nevada County Gold. Available online at < http://nevadacountygold.com/article/pressure-builds-to-end-hydraulic-goldmining >. Accessed February 13, 2012.
- Beale Air Force Base. 2013. Beale's History: Past to Present. Available online at http://www.beale.af.mil/library/factsheets/factsheet.asp?id=3938. Accessed August 3, 2015.
- Beals, R.L. 1933. Ethnography of the Nisenan. University of California Publications in American Archaeology and Ethnology. 31(6):335-414, Berkeley.
- Behnke, R.J. 1992. Native trout of western North America. American Fisheries Society Monograph 6. Bethesda, Maryland.
- Bell, M.C. 1986. Fisheries handbook of engineering requirements and biological criteria. Fish Passage Development and Evaluation Program, U.S. Army Corps of Engineers, North Pacific Division. Portland, Oregon. 290 pp.
- Bennett, J.H. 1983. Geodetic surveys on the Foothills Fault System near Smartville, Yuba County, California Geology, V.36: pp 51-53 AS CITED IN: James, L. Allen. 1988. Historical transport and storage of hydraulic mining sediment in the Bear River, California. A dissertation submitted to the Graduate School of the University of Wisconsin-Madison in partial fulfillment of the requirements for the degree of Doctor of Philosophy, p 1-285.
- Bieling, D.G., R.M. La Jeunesse, and J.H. Pryor. 1996. Skyrocket: A Central Sierran Paleoindian Archaic Transition Site. Current Research in the Pleistocene 13:4-6.
- Bisson, P. A., J. L. Nielsen, and J. Ward. 1988. Summer production of coho salmon stocked in Mount St. Helens streams from three to six years posteruption. Proc. West. Assoc. Fish and Wildl. Agencies and Western Div. Amer. Fish. Soc., Albuquerque, NM: 348-370.

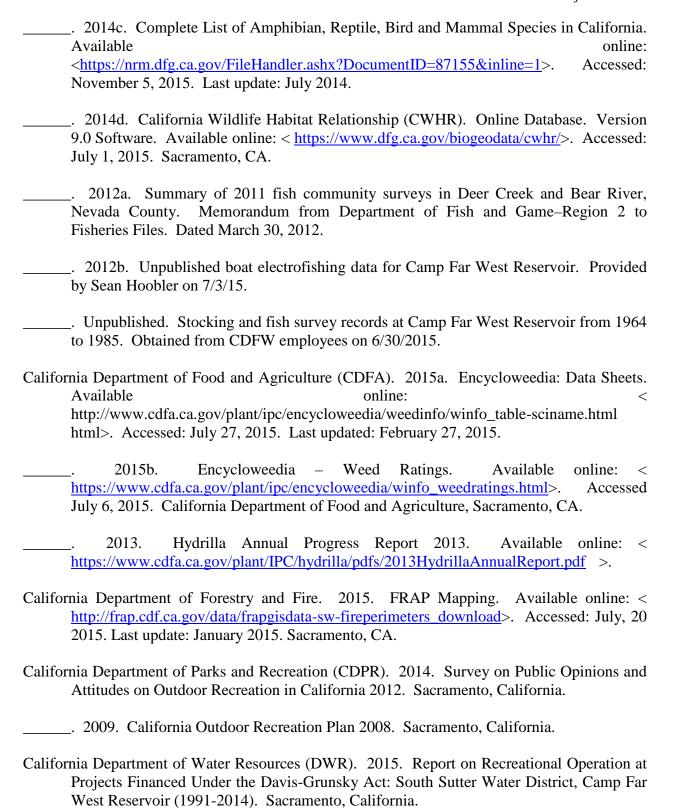
- Bisson, P. A., J. L. Nielsen, R.A. Palmason, and L.E. Gore. 1982. A system of naming habitat types in small streams, with examples of habitat utilization by salmonids during low streamflow. Pages 62-73 in Armantrout, N.B., ed., in Acquisition and Utilization of Aquatic Habitat Information, Western Division, AFS, Portland, OR. 1982.
- Bloomer, W.W. and D. Jaffe. 2009. A High Sierran Nexus: Hot Obsidian Data from Donner Memorial State Park. Proceedings of the Society for California Archaeology 21:109-115.
- Brown, L.R., and P.B. Moyle. 1993. Distribution, Ecology, and Status of the Fishes of the San Joaquin River Drainage, California. Published in California Fish and Game: Conservation of Wildlife Through Education, Volume 79, summer 1993, Number 3, Page 96.
- Busby, P.J., T.C. Wainwright and G.J. Bryant. 1996. Status review of West Coast steelhead from Washington, Idaho, Oregon, and California. U.S. Department of Commerce, NOAA Technical Memorandum, NMFS-NWFSC-27. 261 pp.
- Bustard, D.R., and D.W. Narver. 1975. Aspects of the winter ecology of juvenile coho salmon and steelhead trout. J. Fish. Res. Board Can. 32: 667-680.
- CALFED and Yuba County Water Agency (YCWA). 2005. Draft Implementation Plan from Lower Yuba River Anadromous Fish Habitat Restoration: Multi-Agency Plan to Direct Near-Term Implementation of Prioritized Restoration and Enhancement Actions and Studies to Achieve Long-Term Ecosystem and Watershed Management Goals. Prepared by Lower Yuba River Fisheries Technical Working Group. October 2005.
- CalFlora: Information on California plants for education, research and conservation. Berkeley, CA. 2015. The CalFlora Database. Available online: < http://www.calflora.org/>. Accessed July 27, 2015. Last updated: 2015.
- California Air Resources Board (CARB). 2013. Ambient Air Quality Standards. Available online: < http://www.arb.ca.gov/research/aaqs/aaqs2.pdf>. Accessed June 15, 2015. Last updated June 4, 2013.
- California Department of Boating and Waterways (CDBOW). 2015. Water hyacinth. Available online: < http://www.dbw.ca.gov/BoaterInfo/WaterHyacinth.aspx>. Accessed: July 27, 2015. Last updated: January 2015.
- _____. 2014. *Egeria densa*. Available online: < http://www.dbw.ca.gov/Environmental/EgeriaDensaGenInfo.aspx >. Accessed: July 27, 2015. Last updated: September 2014.



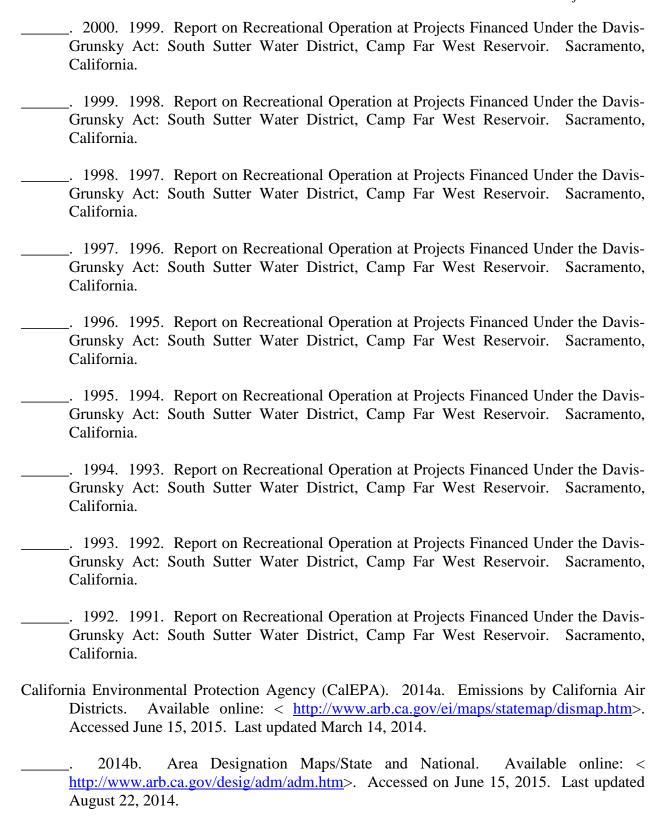
1996a. Steelhead Restoration and Management Plan for California. Prepared by D. McEwan and T. Jackson. Inland Fisheries Division, Sacramento, CA.
1996b. Spring-Run Chinook Salmon Status Review.
1993. Restoring Central Valley streams: A plan for action. The Resources Agency, CDFG, Sacramento, California. November 1993.
1991a. Draft Report: Lower Bear River Instream Flow and Temperature Recommendations. August 1991.
1991b. Lower Yuba River Fisheries Management Plan. The Resources Agency, CDFG, Stream Evaluation Report No. 91-1. February 1991.
1987. Five-year status report: Western Yellow-billed cuckoo. Nongame Bird and Mammal Section.
1983. The Mother Lode Deer Herd management plan.
1976. A Plan for California Deer. Sacramento, CA.
California Department of Fish and Wildlife (CDFW). 2015a. California Natural Diversity Database. RareFind 5. Available online: < http://www.dfg.ca.gov/biogeodata/cnddb/mapsanddata.asp >. Accessed July 1, 2015. California Department of Fish and Wildlife, Sacramento, CA.
2015b. Species of Special Concern List. Available online: < https://www.dfg.ca.gov/wildlife/nongame/ssc/ >. Accessed July 1, 2015. California Department of Fish and Wildlife. Sacramento, CA.
2015c. Special Animals List. Natural Diversity Database. October 2015. Periodic publication. 51 pp.
2015d. New Zealand Mudsnail. Available online: <
https://www.wildlife.ca.gov/Conservation/Invasives/Species/NZmudsnail >. Accessed July 27, 2015. Last updated 2015.
2015e. State and Federally Listed Endangered, threatened, and Rare Plants of California. Available online: < https://nrm.dfg.ca.gov/FileHandler.ashx?DocumentID=109390&inline >. Accessed July 27, 2015. California Department of Fish and Wildlife.
2015f. Aquatic Invasive Species Decontamination Protocol. Available online: < https://www.wildlife.ca.gov/Conservation/Invasives/Quagga-Mussels >. Accessed July 27, 2015.

2014.

South Sutter Water District



South Sutter Water District



- California Herps: A Guide to the Amphibians and reptiles of California. Giant Garter snake *Thamnophis gigas*. Available online: < http://www.californiaherps.com/snakes/pages/t.gigas.html#originaldescription>. Accessed: August 10, 2015.
- California Invasive Plant Council (Cal-IPC). 2015. California Invasive Plant Inventory Database. Available online: < http://www.cal-ipc.org/paf/ >. Accessed July 2, 2015. California Invasive Plant Council, Berkeley, CA.
- ______. 2014. California Invasive Plant Profiles. Available online: < http://www.cal-ipc.org/ip/management/plant_profiles/index.php>. Accessed July 27, 2015.
- California Native Plant Society (CNPS). 2015. California Native Plant Society Rare Plant Program The California Rare Plant Ranking System. Available online: < http://www.cnps.org/cnps/rareplants/ranking.php>. Accessed July 2, 2015. California Native Plant Society, Sacramento, CA.
- California Wetlands Information System (CWIS). 1998. Defining Wetlands. California Resources Agency. http://resources.ca.gov/wetlands/introduction/defining_wetlands.html>
- Cal Weed Mapper. 2015. *Myriophyllum spicatum* (Eurasian watermilfoil). Available online: < http://calweedmapper.cal-ipc.org/maps/?species=90>. Accessed: July 27, 2015. Last updated: 2015.
- Central Valley Regional Water Quality Control Board. 1998. Basin Plan. Fourth Edition, The Sacramento River Basin and the San Joaquin River Basin. State of California Regional Water Quality Control Board, Central Valley Region. Revised in October 2007 with the Approved Amendments. Sacramento, California. Available online: http://www.waterboards.ca.gov/centralvalley/water_issues/basin_plans/sacsjr.pdf. Accessed June 2015.
- Centre for Agriculture and Biosciences International (CABI). 2015. Invasive Species Compendium. Wallingford, UK: CAB International. Available online: < http://www.cabi.org/isc/>. Accessed: July 10, 2015. Last updated: 2015.
- Chamberlain, W.H. and H.L. Wells. 1879a. History of Sutter County, California. Oakland: Thompson and West.
- ______. 1879b. History of Yuba County, California with illustrations descriptive of its scenery, residences, public buildings, fine blocks and manufactories, from original sketches by artists of the highest ability. Thompson and West, Oakland.
- Chambers, J.S. 1956. Research relating to study of spawning grounds in natural areas. Fish Pasage Development and Evaluation Program, Progress Report No. 5, 1956. U.S. Army Corps of Engineers, North Pacific Division. Portland Oregon. pp. 88-94.

- Clark, W.B. 1970. *Gold Districts of California*. Bulletin 193 California Division of Mines and Geology, Sacramento, California.
- _____. 1963. Gold districts of California: California Department of Conservation, Division of Mines and Geology: Bulletin 193, 199 p., 1 plate (some revisions through 1969; 7th printing, 1998).
- Claudi, R. and K. Prescott. 2011. Examination of Calcium and pH as predictors of Dreissenid Mussel Survival in the California State Water Project. Prepared for the California Department of Water Resources, Division of Operations and Maintenance, Aquatic Nuisance Species Program.
- Clewlow, C. W., R. D. Ambro, A. G. Pastrom, S. G. Botkin, and M. R. Walsh. 1984. CA-NEV-407 Stage II Final Report for Archaeological Data Recovery Program (03-NEV-20, P.M. R6.5/12.2 03210-029421 Contract 30925). Submitted to the Environmental Branch, California Department of Transportation, District 3, Marysville. Prepared by Ancient Enterprises, Inc., Santa Monica.
- Collie, N. and E. W. Lathrop. 1976. Chemical characteristics of the standing water of a vernal pool on Santa Rosa Plateau, Riverside County, California. Institute of Ecology, Publication 9, University of California, Davis.
- Compas, L. 2003. Prehistoric and Ethnographic Land Use at Lake Almanor: A Tribute to Dr. Makoto Kowta. Proceedings of the Society for California Archaeology 16:89-94.
- Contra Costa County. 2006. Species accounts: Giant Garter Snake. Available online: < http://www.co.contra-costa.ca.us/depart/cd/water/HCP/archive/final-hcp/pdfs/apps/AppD/09agartersnake_9-28-06_profile.pdf>. Accessed: July 30, 2015. Contra Costa County, CA.
- Cook, S.F. 1976. The Conflict Between the California Indians and White Civilization. University of California Press. Berkeley.
- _____. 1955. The Epidemic of 1830-1833 in California and Oregon. University of California Publications in American Archaeology and Ethnology 3(3): 303-326. Berkeley.
- Cowardin, L.M., V. Carter, F.C. Golet, and E.T. LaRoe. 1979. Classification of wetlands and deepwater habitats of the United States. US Fish & Wildlife Service Publication. Fish and Wildlife Service (FWS), Office of Biological Services (OBS). Washington, D.C. 79(31)
- Data.gov. 2009. FEMA Flood Insurance Rate Maps (FIRM) GIS data. Data available from: http://www.data.gov/. Accessed August 21, 2015. Last updated 2009.

- Davis, J. A., A. R. Melwani, S. N. Bezalel, J. A. Hunt, G. Ichikawa, A. Bonnema, W. A. Heim, D. Crane, S. Swenson, C. Lamerdin, and M. Stephenson. 2009. Contaminants in Fish from California Lakes and Reservoirs: Technical Report on Year One of a Two-Year Screening Survey. A Report of the Surface Water Ambient Monitoring Program (SWAMP). California State Water Resources Control Board, Sacramento, CA.
- Davis, J. A., T. Flemming, D. Rasmussen, B. Brodberg, M. Lyons, C. Foe, M. Adams, T. Kimball, M. Stephenson, G. Ichikawa, D. Stevens, D. Crane, C. Lamerdin, J. Parker, M. Sigala, B. Jakl, G. Sibbald, M. Puckett, R. Holmes, and A. Bonnema. 2007. Sampling and Analysis Plan for a Screening Study of Bioaccumulation in California Lakes and Reservoirs. Prepared by the Surface Water Ambient Monitoring Program (SWAMP) Bioaccumulation Oversight Group (BOG). San Francisco Estuary Institute, Oakland, CA. September 25. URL: http://www.swrcb.ca.gov/404.shtml? >.
- deBecker, S. and A. Sweet. 1988. Crosswalk between wildlife habitat relationships (WHR) and California vegetation classifications. Pages 21-39 in: K.E. Mayer, and W.F. Laudenslayer, (Eds). 1988. A guide to wildlife habitats of California. State of California, The Resources Agency, Department of Forestry and Fire Protection, Sacramento, California.
- Delay, P.J. 1924. History of Yuba and Sutter Counties, California. Historic Record Company, Los Angeles, California.
- Dendy, F.E. and W.A. Champion. 1978. Sediment deposition in US reservoirs: summary of data reported through 1975. USDA Miscellaneous Publication 1362.
- Dillon, B.D. 2002. California Paleoindians: Lack of Evidence or Evidence of a Lack? In Essays in California Archaeology: A Memorial to Franklin Fenenga. Edited by W.J. Wallace and F.A. Riddell, pp. 110-128. Contributions of the Archaeological Research Facility 60, Berkeley.
- DiTomaso, J. 2010. *Cabomba caroliniana*. Invasive Species List and Scorecards for California. Information Center for the Environment. University of California, Davis. Available online. http://ice.ucdavis.edu/invasives/scorecard/cabomba-caroliniana-scorecard. Accessed July 27, 2015. Last updated: 2010.
- DiTomaso, J.M., E.A. Healy. 2007. Weeds of California and other Western States. University of California Natural Resources. Oakland, CA.
- DiTomaso, J.M., G.B. Kyser, S.R. Oneto, R.G. Wilson, S.B. Orloff, L.W. Anderson, S.D. Wright, J.A. Roncoroni, T.L. Miller, T.S. Prather, C. Ransom, K.G. Beck, C. Duncan, K.A. Wilson, and J.J. Mann. 2013. Weed Control in Natural Areas in the Western United States. Weed Research and Information Center, University of California. 544 pp.

- Donaldson, S. and W. Johnson. 2002. Eurasian Watermilfoil. Fact Sheet 02-09. Cooperative Extension, University of Nevada. Reno, Nevada. Available online: http://www.unce.unr.edu/publications/files/nr/2002/FS0209.pdf>.
- Duellman, W.E. and L. Trueb. 1986. Biology of Amphibians. McGraw-Hill Publishing Company, New York.
- ECORP Consulting, Inc. 2014. Instream flow and sediment studies for Bear River and Deer Creek, Nevada County, California. Prepared for Nevada Irrigation District, 6 March 2014.
- ______. 2005. Draft results of the 2004 (Year 1) amphibian monitoring program for foothill yellow-legged frog and mountain yellow-legged frog. El Dorado Hydroelectric Project (FERC Project No. 184). Report to El Dorado Irrigation District. May 18, 2005.
- Eerkens, J.W., J.R. Ferguson, M.D. Glascock, C.E. Skinner, and S.A. Waechter. 2007. Reduction Strategies and Geochemical Characterization of Lithic Assemblages: A Comparison of Three Case Studies from Western North America. American Antiquity 72:585-597.
- Edwards, S.W. 2000. Flaked Stone Basalt Technology in the Northern Sierra Nevada of California. Journal of California and Great Basin Anthropology 22:361-374.
- Eisler, R. 1987. Mercury hazards to fish, wildlife and invertebrates: A synoptic review. USFWS Biological Report 85(1.10). Contaminant Hazard Reviews Report No. 10.
- Ellis, S.R. 1987. Five-year status report: giant garter snake. California Department of Fish and Game. Inland fisheries Division. Endangered Species Project. July 1, 1987.
- Elsasser, A.B. 1978. Development of regional prehistoric cultures. In R. F. Heizer, vol. ed., Handbook of North American Indians, Vol. 8: California: 37-58. Washington, D.C.: Smithsonian Institution.
- ______. 1960. Reports of the University of California Archaeological Survey No. 51: The Archaeology of the Sierra Nevada in California and Nevada. The University of California Archaeological Survey: Berkeley.
- Elston, R.G. 1986. Prehistory of the Western Area. In Great Basin, Edited by W.L. D'Azevedo, pp. 135-148. Handbook of North American Indians, vol. 11, W.C. Sturtevant, general editor. Smithsonian Institution, Washington, D.C.
- Elston, R.G., J.O. Davis, A. Leventhal, and C. Covington. 1977. The Archaeology of the Tahoe Reach of the Truckee River. Report Prepared for the Tahoe-Truckee Sanitation Agency. Report on file, U.S. Forest Service, Tahoe National Forest, Nevada City, California.

- Eng, L.L., D. Belk and C.H. Eriksen. 1990. Californian Anostraca: Distribution, habitat, and status. Journal of Crustacean Biology 10:247–277.
- Engineering and Mining Journal. 1905. The Engineering and Mining Journal, Vol. 80, July to December 1905. The Engineering and Mining Journal Incorporated, New York.
- Eriksen, C. H. and D. Belk. 1999. Fairy shrimps of California's puddles, pools, and playas. Mad River Press, Eureka, California.
- Everest, F.H. and D.W. Chapman. 1972. Habitat selection and spatial interaction by juvenile chinook salmon and steelhead trout in two Idaho streams. Journal Fisheries Research Board of Canada 29:91-100.
- Everest, F.H., G.H. Reeves, J.R. Sedell, J. Wolfe, D. Hohler and D.A. Heller. 1986. Abundance, behavior, and habitat utilization by coho salmon and steelhead trout in Fish Creek, Oregon, as influenced by habitat enhancement. U.S. Forest Service annual report to Bonneville Power Administration. 1986.
- Faye, Paul-Louis. 1923. Notes on the Southern Maidu. University of California Publications in American Archaeology and Ethnology 20(3):35-53. Berkeley.
- Federal Energy Regulatory Commission (FERC). 2007. Environmental Inspection Report. San Francisco, California.
- Federal Register. 2001. Responsibilities of Federal Agencies to Protect Migratory Birds. Volume 66. 3853-3856
- Fontaine, B. 1988. Biological evaluation of fish habitat improvement projects. In: A Training in Stream Habitat Rehabilitation. Oregon American Fisheries Society, Portland, OR.
- Foothills Water Network (FWN). 2015a. Bear River Summary. http://www.foothillswaternetwork.org/about%20us/interactive-journey/bear-summary.php. Accessed July 25, 2015.
- _____. 2015b. Bear River Ecology. Available online: http://www.foothillswaternetwork.org/about%20us/interactive-journey/bear-ecology.php>. Accessed: August 19, 2015. Coloma, CA.
- Forbes, J. 1969. Native Americans of California and Nevada. Naturegraph Publishers. Healdsburg.
- Foster, D.G., J. Betts, and L. Sandelin. 2002. The Association of Style 7 Rock Art and the Martis Complex in the Northern Sierra Nevada of California. Proceedings of the Society for California Archaeology 15:66-93.

- Foster, J. 2005. Patterson Sand & Gravel. *Lincoln News Messenger*. < http://www.lincolnnewsmessenger.com/article/patterson-sand-gravel-planning-expand>
- Foster Wheeler Environmental Corporation and JRP Historical Consulting Services. 2000. California Historic Military Historic Buildings and Structures Inventory, Vol I: Inventory of Historic Buildings and Structures on California Military Installations. Prepared for U.S. Army Corps of Engineers, Sacramento, California.
- Gaines, D.A. 1977. The valley riparian forests of California: Their importance to bird populations. In Ann Sands (editor) Riparian Forests in California: Their ecology and conservation. Institute of Ecology Publication 15, Univ. of California, Davis, CA. 57-85.
- ______. 1974. Review of the status of the Yellow-billed Cuckoo in California: Sacramento Valley populations. Condor 76:204-209.
- Gallagher, S.P. 1996. Seasonal occurrence and habitat characteristics of some vernal pool branchiopoda in northern California, U.S.A. Journal of Crustacean Biology 16:323-329.
- Garrett, K. and J. Dunn. 1981. Birds of southern California. Los Angeles Audubon Soc. 408pp.
- Geomatrix Consultants, Inc. (Geomatrix). 1997. Assessment of sediment sources in the Bear River Watershed above Drum Afterbay; Nevada and Placer Counties, California. Prepared for PG&E, San Francisco, CA December 1997, Project No.: 2074.34.
- Gifford, E.W. 1927. Southern Maidu Religious Ceremonies. *American Anthropologist* 29(3):214-257.
- Gilbert, G.K. 1917. Hydraulic mining debris in the Sierra Nevada. U.S. Geological Survey Prof. Paper 105, 155pp.
- Good, T.P., R.S. Waples, and P. Adams (editors). 2005. Updated status of federally listed ESUs of West Coast salmon and steelhead. U.S. Dept. Commer., NOAA Tech. Memo. NMFS-NWFSC-66, 598 p.
- Greenland, P. 2001. Hydraulic Mining in California: A Tarnished Legacy. The Arthur H. Clark Company, Spokane, Washington.
- Grenier, J. L., A. Melwani, J. Hunt, S. Bezalel, J. Davis, G. Ichikawa, B. Jakl, W. Heim, A. Bonnema and M. Gassel. 2007. California Bay-Delta Authority Fish Mercury Project: Year 1 Annual Report Sport Fish Sampling and Analysis. San Francisco Estuary Institute, Oakland, CA. CBDA Project # ERP 02D-P67 May. http://www.waterboards.ca.gov/water_issues/programs/tmdl/records/region_5/2007/ref2_698.pdf.

- Grinnell, J. and A. H. Miller. 1944. The distribution of the birds of California. Pac. Coast Avifauna No. 27. 608pp.
- Gudde, E. G. 1975. California Gold Camps. University of California Press, Berkeley.
- Hallock, R. J. 1989. Upper Sacramento River steelhead, *Oncorhynchus mykiss*, 1952-1988. A report prepared for the U.S. Fish and Wildlife Service, Red Bluff, CA, 86 p.
- Hallock, R. J., W. F. Van Woert, and L. Shapovalov. 1961. An Evaluation of Stocking Hatchery-Reared Steelhead Rainbow Trout (*Salmo gairdneri gairdneri*) in the Sacramento River System. California Department of Fish and Game. Fish Bulletin No. 114.
- Hartman, G. F. 1965. The role of behavior in the ecology and interaction of underyearling coho salmon (*Oncorhynchus kisutch*) and steelhead trout (*Salmo gairdneri*). J. Fish. Res. Bd. Can., 20:1035-1081.
- Hayes, M.P. and M.R. Jennings. 1988. Habitat correlates of distribution of the California redlegged frog. (*Rana aurora draytonii*) and the foothill yellow-legged frog (*Rana boylii*): Implications for management. Pages 144-158 In: R.C. Szaro, K.E. Severson, and D.R. Patton (technical coordinators), Proceedings of the symposium on the management of amphibians, reptiles, and small mammals in North America. United States Department of Agriculture, Forest Service, General Technical Report (RM-166):1-458.
- Heizer, R.F. and C. William Clewlow, Jr. 1973. Prehistoric Rock Art of California. 2 vols. Ballena Press, Ramona, California.
- Helm, B.P. 1998. Biogeography of eight large branchiopods endemic to California. Pp. 124-140. In: C.W. Witham, E. Bauder, D. Belk, W. Ferren, and R. Ornduff, eds. Ecology, Conservation and Management of Vernal Pool Ecosystems. California Native Plant Society. Sacramento, California.
- Henry, C. D. and M. E. Perkins. 2001. Sierra Nevada-Basin and Range transition near Reno, Nevada: Two stage development at 12 and 3 Ma. Geology, vol. 29, no. 8, p. 719-722, as cited in Pacific Gas and Electric, Piedmont Geosciences, Inc. 2003. Surpless et al. 2000.
- Heyl, G.R. 1948. Foothill copper-zinc belt of the Sierra Nevada, California, in Bramel, H.R., Cox, M.W., Eric, J.H., Heyl, G.R., Ransome, A.L., and Wyant, D.G., eds., Copper in California: California Division of Mines and Geology Bulletin, v. 144, p. 11–29.
- Hoddle, M.S. 2014. Quagga & Zebra Mussels. Center for Invasive Species Research, University of California Riverside. Available online: http://cisr.ucr.edu/quagga_zebra_mussels.html>. Accessed July 27, 2015.

- ______. 2010. Didymo (or Rock Snot) Didymosphenia geminata. Center for Invasive Species Research. University of California, Irvine. Available online: < http://cisr.ucr.edu/didymo_rock_snot.html>.
- Holland, D.C. 1991. A synopsis of the ecology and status of the western pond turtle (*Clemmys marmorata*) in 1991. Prepared for USFWS, National Ecology Research Center, San Simeon Field Station. 141 pp. plus Appendices.
- Holland, R. F. 1998. Great Valley vernal pool distribution, photo revised 1996. Pages 71-75 in: C. W. Witham, E. T. Bauder, D. Belk, W. R. Ferren Jr. and R. Ornduff, editors. Ecology, conservation, and management of vernal pool ecosystems--Proceedings from a 1996 Conference. California Native Plant Society, Sacramento, California.
- ______. 1988. Vernal Pools. Pp 1012-1014 In: M.E. Barbour and J. Major (eds.), Supplement to Terrestrial Vegetation of California (new expanded edition). California Native Plant Society Special Publication No. 9. Sacramento, CA.
- Holliday, J.S. 1981. The World Rushed In: The California Gold Rush Experience, An Eyewitness Account of a Nation Heading West. Simon and Schuster, New York.
- HTE Engineering. 2014. Camp Far West Dam Hydroelectric Project. Available online at http://www.hydrotech-eng.com/projects/camp-far-west/. Accessed August 1, 2015.
- Hughes, J.M. 1999. Yellow-billed Cuckoo (*Coccyzus Americanus*). In A. Poole and F. Gill, editors, The Birds of North America, No. 418. The Birds of North America, Inc., Philadelphia, PA. 28 pp.
- Hunerlach, M. P., J. J. Rytuba, and C. N. Alpers. 1999. Mercury Contamination from Hydraulic Placer-Gold Mining in the Dutch Flat Mining District, California. U.S. Geological Survey Water-Resources Investigations. Report 99-4018B, pp. 179-189. URL: http://ca.water.usgs.gov/mercury/dutch/index.html.
- Invasive.org. 2014. Curly-leaved pondweed. Available online: http://www.invasive.org/browse/subinfo.cfm?sub=6219>. Accessed July 27, 2015. Last updated June 12, 2015. Invasive.org is a joint project of the Center for Invasive Species and Ecosystem Health and USDA APHIS PPQ, with additional support from USDA National Institute of Food and Agriculture and USDA Forest Service.
- Jackson, R. J., and H. S. Ballard. 1999. Once Upon A Micron: A Story of Archaeological Site CA-ELD-145 Near Camino, El Dorado County, California. Submitted to CALTRANS District 3, Environmental Branch, Marysville. Submitted by Pacific Legacy, Incorporated. Cameron Park, California.

- Jackson, R. J., T. L. Jackson, C. Miksicek, C. K. Roper, and D. Simons. 1994. Framework for Archaeological Research and Management, National Forests of the North-Central Sierra Nevada. Submitted to the USDA Forest Service, Eldorado National Forest, Placerville, California.
- Jackson, T. W., H. Rand, and S. Wee. 1982. Tahoe National Forest: History of the Tahoe National Forest: 1840-1940. United States Department of Agriculture. Tahoe National Forest Report No. 15.
- James, A. 2014. L. Allen James Curriculum Vitae. http://people.cas.sc.edu/ajames/__James.vita.pdf. Accessed July 25, 2015. . 2004. Tailings fans and valley-spur cutoffs created by hydraulic mining. Earth Surface Processes and Landforms 29 (7): 869-882. 2003. Glacial erosion and geomorphology in the northwest Sierra Nevada, CA. Geomorphology 55 (1-4): 283-303. Time and the persistence of alluvium: River engineering, fluvial geomorphology, and mining sediment in California. Geomorphology 31: 265-290. _. 1995. Diversion of the upper Bear River: glacial diffluence and Quaternary erosion, Sierra Nevada, CA. Geomorphology 14, 131-148. . 1993. Sustained reworking of hydraulic mining sediment in California: G.K. Gilbert's sediment wave model reconsidered: Zeitschrift für Geomorphologie, Suppl.- Bd. 88, p. 49–66. . 1991. Quartz concentration as an index of sediment mixing: hydraulic mine-tailings in the Sierra Nevada, California: Geomorphology, v. 4, p. 125–144. _____. 1988. Historical transport and storage of hydraulic mining sediment in the Bear River,
- James, A., J. Harbor, D. Fabel, D. Dahms, and D. Elmore. 2002. Late Pleistocene Glaciations in the Northwestern Sierra Nevada, California, Quaternary Research 57: 409-419.

California. University of Wisconsin - Madison. 284 pp.

- Jennings, M.R. and M.P. Hayes. 1994. Amphibian and Reptile Species of Special Concern in California. Final report submitted to the (CDFG), Inland Fisheries Division, Rancho Cordova, CA under contract number 8023.
- Jensen, P.M. 1997. Archaeological Inventory Survey: Ron Ward Subdivision and Development Project Area, 473-Acres Near Camp Far West Reservoir, Nevada County, California. Jensen and Associates. Chico, California.

- Jepson Interchange. 2015. Jepson Flora Project: Jepson Interchange for California Floristics: *Packera layneae*. Available online: http://ucjeps.berkeley.edu/cgibin/get_cpn.pl?77389>. Accessed: August 14, 2015. Berkeley, CA.
- Jewell, D.P. 1964. Part 1: Archeology of the Oroville Dam Spillway. California Division of Beaches and Parks, Archeological Report 10:1-39, Sacramento.
- Johnson, J.J. and D.J. Theodoratus (editors). 1978. Cultural Resources of the Marysville Lake, California Project (Parks Bar Site), Yuba and Nevada Counties, California. Report on file, U.S. Army Corps of Engineers, Sacramento, California.
- Johnson, J.J. and B. Eddy. 1985. Garden Bar Dam and Reservoir Water Power Project Intensive Cultural Resources Survey. The Foundation of California State University Sacramento. Sacramento, California.
- Jones and Stokes. 2005. Assessment of habitat conditions for Chinook salmon and steelhead in western Placer County, California. Prepared for Placer County Planning Department.
- Jones, T.L. 1982. Archaeological Survey of the Hawkfly and the North Yuba Timber Compartments and the Pride Timber Sale. Anthropological Studies Center, Cultural Resources Facility, Sonoma State University, Rohnert Park, California. Report on file, U.S. Forest Service, Tahoe national Forest, Nevada City, California.
- JRP Historical Consulting Services and California Department of Transportation (Caltrans). 2000. Water Conveyance Systems in California: Historic Context Development and Evaluation Procedures. Prepared jointly by JRP Historical Consulting Services and California Department of Transportation. December 2000.
- Jurek, R.M. 1988. Five-year status report. Bald Eagle. Unpublished Report. Sacramento, CA: California Department of Fish and Game, Wildlife Management Division.
- Justice, N.D. 2002. Stone Age Spear and Arrow Points of California and the Great Basin. Indiana University Press, Bloomington.
- Keeley, J.E. 1984. Characterization and Global Distribution of Vernal Pools. Available online: h. zedler_0.pdf>. Accessed: August 17, 2015. University of Merced. Merced, CA.
- Keeley, J. E. and P. H. Zedler. 1998. Characterization and global distribution of vernal pools. Pages 1-14 in: C. W. Witham, E. T. Bauder, D. Belk, W. R. Ferren Jr. and R. Ornduff, editors. Ecology, conservation, and management of vernal pool ecosystems proceedings from a 1996 Conference, California Native Plant Society, Sacramento, California. 285 pages.

- Kelley, R.L. 1959. Gold vs. Grain: The Hydraulic Mining Controversy in California's Sacramento Valley, A Chapter in the Decline of the Concept of Laissez Faire. The Arthur C. Clark Company, Glendale, California.
 ______. 1989. Battling the inland Sea: American Political Culture, Public Policy, and the Sacramento Valley, 1850-1986. University of California Press, Berkeley.
- Kelsey, C.E. 1971. Census of Non-reservation California Indians, 1905-1906 Berkeley, California: Archaeological Research Facility, Department of Anthropology, University of California, Berkeley.
- Keyes. 1878. Keyes vs Little York Gold Washington Co., et al., California District Court, 10th Dist., Sutter County, Judge Philip w. Keyser presiding [cited in James 1988].
- King, J.L., M.A. Simcovich, and R.C. Brusca. 1996. Species richness, endemism and ecology of crustacean assemblages in northern California vernal pools. Hydrobiologia. Volume 328: 85-116.
- Kowta, M. 1988. The Archaeology and Prehistory of Plumas and Butte Counties, California: An Introduction and Interpretive Model, California Archaeological Site Inventory, Manuscript on file at the Northeast Information Center.
- Kroeber, A.L. 1929. The Valley Nisenan. University of California Publications in American Archaeology and Ethnology 24(4):253-290. Berkeley.
- ______. 1925. Handbook of the Indians of California. Bureau of American Ethnology Bulletin 78. Washington.
- Kupferberg, S.J. 1996a. Hydrologic and geomorphic factors affecting conservation of a riverbreeding frog (*Rana boylii*). Ecological Applications 6:1322–1344.
- ______. 1996b. The ecology of native tadpoles (*Rana boylii* and *Hyla regilla*) and the impacts of invading bullfrogs (*Rana catesbeiana*) in a northern California river. Ph.D. dissertation.
- Kuwabara, J.S., C.N. Alpers, M. Marvin-Dipasquale, B.R. Topping, J.L. Carter, A.R. Stewart, S.V. Fend, F. Parchaso, G.E. Moon, and D.P. Krabbenhoft. 2003. Sediment-water Interactions Affecting Dissolved-mercury Distributions in Camp Far West Reservoir, California: U.S. Geological Survey Water Resources Investigation Report 03-4140, 61 p.: http://water.usgs.gov/pubs/wri/wri034140/
- La Jeunesse, R.M. and J.H. Pryor. 2003. Paleoindian/Archaic Transition Rock Feature. Current Research in the Pleistocene 20:42-44.
- ______. 2002. Early-Holocene Charmstone Assemblage from the Skyrocket Site (CA-CAL-629/620). Current Research in the Pleistocene 19:55-57.

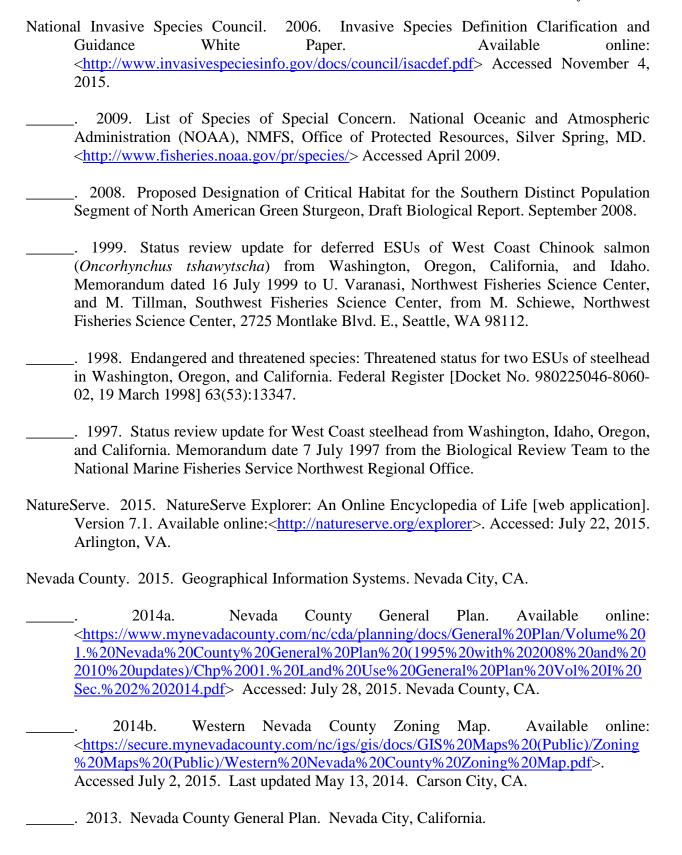
·	2001. Bifacial Blanks and the Paleoindian Archaic Transition. Current Research in the Pleistocene 18:34-36
	2000. Early-Holocene Screper Assemblage from the Skyrocket Site (CA-CAL-629/620). Current Research in the Pleistocene 17:53-55.
	1999. Early-Holocene Cultural Sequence in the Central Sierra of California. Current Research in the Pleistocene 16:50-52.

- Lawler, S.P., D. Dritz, T. Strange, and M. Holyoak. 1999. Effects of Introduced Mosquitofish and Bullfrogs on the Threatened California Red-Legged Frog. Conservation Biology, 13:613-622.
- Leidy, R.A. 1984. Distribution and ecology of stream fishes in the San Francisco Bay drainage. Hilgardia 52: 1-175.
- Leventhal, A. 1977. Appendix IV. Modification of the Thomas Point Key. In The Archaeology of the Tahoe Reach of the Truckee River R. Elston, J.O., A. Leventhal, and C. Covington. Report Prepared for the Tahoe-Truckee Sanitation Agency. Report on file, U.S. Forest Service, Tahoe National Forest, Nevada City, California.
- Lindgren, W. 1911. The Tertiary Gravels of the Sierra Nevada of California. Department of the Interior US Geological Survey Professional Paper 73. Washington Government Printing Office. 226 pages.
- Lindley, S.T., R.S. Lindley, R. Schick, E. Mora, P.B. Adams, J.J. Anderson, S. Greene, C. Hanson, B.P. May, D. McEwan, R.B. MacFarlane, C. Swanson, and J.G. Williams. 2007. Framework for assessing viability of threatened and endangered Chinook salmon and steelhead in the Sacramento-San Joaquin Basin. San Francisco Estuary and Watershed Science Volume 5: California Bay-Delta Authority Science Program and the John Muir Institute of the Environment.
- Lindstrom, S. G. 1993. Great Basin Fisherfolk: Optimal diet breadth modeling the Truckee River aboriginal subsistence fishery. Ph.D.diss., University of California, Davis.
- Lindstrom, S. G., S. A. Waechter, M. Rucks, and R. Reno. 2007. Volume I: Report: From Ice Age to Ice Works: Archaeological, Ethnohistorical, and Historical Studies for the Truckee River Legacy Trail Project (Phase 3). Submitted by Far Western Anthropological Research Group, Inc., Davis. Submitted to Town of Truckee. Truckee, California.
- Littlejohn, H.W. 1928. Nisenan Geography. Manuscript in Bancrofeet Library, University of California, Berkeley.

- Markley, R.E. and D.A. Day. 1992. Regional Prehistory and California-Great Basin Interaction: An Assessment of Recent Archaeological Studies in the Northern Sierra Nevada. Proceedings of the Society for California Archaeology 5:171-192.
- Maslin, P.E., W.R. McKinney and T.L. Moore. 1996. Intermittent Streams as Rearing Habitat for Sacramento River Chinook Salmon. 1996 Update Internet Report.
- May, J. T., R. L. Hothem, C. N. Alpers, and M. A. Law. 2000. Mercury Bioaccumulation in Fish in a Region Affected by Historic Gold Mining: The South Yuba River, Deer Creek, and Bear River Watersheds, California, 1999. U.S. Geological Survey Open-File Report 00-367. URL: http://ca.water.usgs.gov/archive/reports/ofr00367/ofr00367.pdf >.
- May, P.R. 1970. Origins of Hydraulic Mining in California. The Holmes Book Company, Oakland, California.
- McEwan, D. 2001. Central Valley Steelhead in Contributions to the Biology of Central Valley Salmonids. Brown, R. L. (ed.), Sacramento, CA: California Department of Fish and Game, pp 1-43.
- McGuire, K.R. 2007. Models Made of Glass: A Prehistory of Northeast California. In California Prehistory: Colonization, Culture, and Complexity, edited by Terry L. Jones and Kathryn Klar. Alta Mira Press, Walnut Creek, California.
- McGuire, K., S. A. Waechter, and D. C. Young, Daron Duke. 2006. Volume I Prehistoric Sites: Archaeological Investigations at the Alder Hill Prehistoric Basalt Quarry, Nevada County. Submitted by Far Western Anthropological Research Group, Inc., Davis. Submitted to East West Partners. Truckee, California.
- Mead and Hunt. 2013. Cultural Resources Technical Report: FERC License No. 2997 Amendment. Prepared for South Sutter Water District.
- ______. 2012. Design Report 90% Submittal. Camp Far West Dam Spillway Modification Project (Obermeyer Spillway Gate) FERC No. 2997. Prepared for South Sutter Water District, Trowbridge, CA.
- Meehan, W.R., and T.C. Bjornn. 1991. Salmonid distribution and life histories. Pages 47-82 in Influences of Forest and Rangeland Management on Salmonid Fishes and Their Habitats. W.R. Meehan, editor. American Fisheries Society Special Publication 19. American Fisheries Society. Bethesda, Maryland.
- Merriam C.H. 1966-67. Ethnographic Notes on California Tribes. Robert F. Heizer, ed. 3 pts. University of California Archaeological Survey Reports 68. Berkeley.
- Mikesell, S.B. 2000. California Historic Military Historic Buildings and Structures Inventory, Vol II: The History and Historic Resources of the Military in California 1769-1989. JRP Historical Consulting Services. Davis, California.

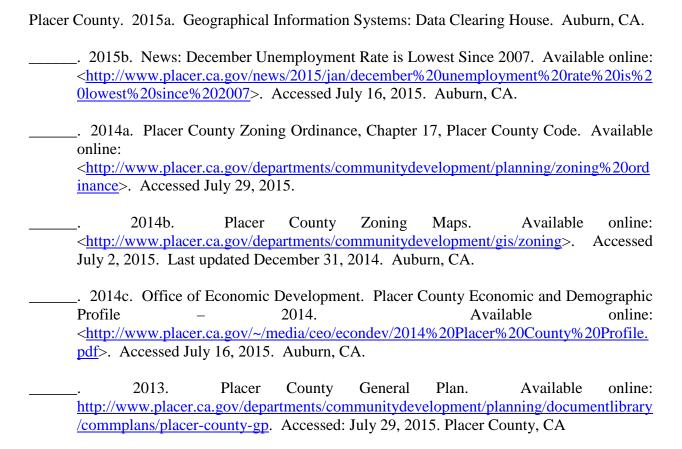
- Mills, T.J. and F. Fisher. 1994. Central Valley Anadromous Sport Fish Annual Run-size, Harvest, and Population Estimates, 1967 through 1991. California Department of Fish and Game.
- Mining and Scientific Press. 1917. Mining and Scientific Press Vol. 114, January to July 1917. Mining and Scientific Press. San Francisco, California.
- Mitchell, W.T. 2010. Age, growth, and life history of steelhead rainbow trout (*Oncorhynchus mykiss*) in the Lower Yuba River, California. Project Report, ICF International, Sacramento, CA.
- Monohan, C. 2007. Data Gaps Analysis for FERC Relicensing on the Yuba and Bear Rivers. Prepared for Foothills Water Network.
- Moore, J. 2009. The Ghost of Procurement Past and the Humbug Basalt: XRF Identification along with Spatial and Temporal Distribution in Portions of Butte, Lassen, Plumas, and Tehama Counties, Northern California. Proceedings of the Society for California Archaeology 21:103-108.
- ______. 2004. California Archaeology. Second Printing. Coyote Press, Salinas.
- Moratto, M. J. 2004. California Archaeology. Second Printing. Coyote Press, Salinas.
- ______. 1999. Cultural Chronology, 1: Regional Context. In Archaeological Synthesis and Research Design, Yosemite National Park, California. Edited by K.L. Hull and M.J. Moratto, pp. 65-120. Yosemite Research Center, Publications in Anthropology No. 21. Yosemite National Park, California.
- Moratto, M.J., S. Davis-King, J. Rosenthal, and L. Sylwester. 2011. A Second Fluted Point from Twaine Hart, California. California Archaeology 3:307-313.
- Mount, J.F. 1995. California Rivers and Streams: The Conflict between Fluvial Process and Land Use. University of California Press, Berkeley.
- Moyle, P.B. 2002. Inland Fish of California, 2nd Edition. University of California Press. Berkeley, California.
- _____. 1976. Inland Fishes of California. University of California Press.
- _____. 1973. Effects of Introduced Bullfrogs, Rana catesbeiana, on the Native Frogs of the San Joaquin Valley, California. Copeia. Vol. 1973, No. 1: 8-22.
- Moyle, P.B., B. Herbold, D. Stevens, L. Miller. 1992. Life History and Status of Delta Smelt in the Sacramento-San Joaquin Estuary, California. Transactions of the American Fisheries Society; 121: 67-77, 1992.

- Moyle, P.B., J.A. Israel, S.E. Purdy. 2008. Salmon, Steelhead, and Trout in California: Status of and Emblematic Fauna, a Report Commissioned by California Trout. 2008. Center for Watershed Sciences, University of California Davis.
- Moyle, P.B., J. J. Smith, R. A. Daniels, and D. M. Baltz. 1982. Distribution and ecology of stream fishes of the Sacramento-San Joaquin Drainage System, California: a review. Univ. Calif. Publ. Zool. 115:225-256.
- Moyle, P.B., P. J. Randall, and R. Nichols, R. M. Yoshiyama, and R. A. Knapp. 1997. Status of Fish and Fisheries. Status of the Sierra Nevada The Sierra Nevada Ecosystem Project, Volume II Chapter 33: 953 973. Don C. Erman, General Editor, and the SNEP Team. US Geological Survey Digital Data Series DDS-43.
- Moyle, P.B. and R. A. Daniels. 1982. Fishes of the Pit River system and Surprise Valley region. Univ. Calif. Publ. Zool. 115: 1-82.
- Moyle, P.B., R. D. Baxter, T. Sommer, T. C. Foin, S. A. Matern. 2004. Biology and Population Dynamics of Sacramento Splittail (*Pogonichthys macrolepidotus*) in the San Francisco Estuary: A Review. San Francisco Estuary and Watershed Science 2:2 (May 2004), Article 3. http://escholarship.org/uc/item/61r48686> Accessed May 2009.
- Moyle, P.B., R.M. Yoshiyama, J. E. Williams, and E.D. Wikramanayake. 1995. Fish Species of Special Concern in California. Ed. 2. Department of Wildlife and Fisheries Biology. U.C. Davis, CA. Prepared for the State of California. The Resources Agency, Department of Fish and Game, Inland Fisheries Division.
- Moyle, P.B., R.M. Yoshiyama, and R.A. Knapp. 1996. Status of fish and fisheries. In Sierra Nevada Ecosystem Project: Final report to Congress, vol. II, chap. 33. Davis: University of California, Centers for Water and Wildland Resources.
- Murphy, G.I. 1943. Sexual dimorphism in the minnows Hesperoleucus and Rhinichthys. Copeia 1943(3):187–188.
- Myers, J.M., R.G. Kope, G.J. Bryant, D. Teel, L.J. Lierheimer, T.C. Wainwright, W.S. Grand, F.W. Waknitz, K. Neely, S.T. Lindley, and R.S. Waples. 1998. Status review of Chinook Salmon from Washington, Idaho, Oregon, and California. US Dept. Commerce NOAA Technical Memo, NMFS-NWFSC-35. http://www.westcoast.fisheries.noaa.gov/publications/status_reviews/salmon_steelhead/chinook/sr1998-chinook1.pdf Accessed April 23, 2009.
- Nafis, G. 2013. A Guide to the Amphibians and Reptiles of California. Available online: http://www.californiaherps.com/frogs/pages/l.catesbeianus.html Accessed July 27, 2015.



- ______. 2012. Nevada County Zoning Ordinance. Available online: https://www.mynevadacounty.com/nc/cda/planning/Pages/Zoning-Ordinance.aspx>. Accessed July 29, 2015. Last updated: January 26, 2012.
- Nevada Irrigation District (NID). 2012. Mercury Removal Project. http://nidwater.com/conservation/mercury-removal-project/. Accessed July 25, 2015.
- _____. 2010 http://nidwater.com/wp-content/uploads/2012/04/SNC_Final_Report_12.15.10.pdf
- _____. 2008. Yuba-Bear Hydroelectric Project. FERC Project No. 2266. Pre-application document. April 2008.
- Nevada Irrigation District (NID) and Pacific Gas and Electric Company (PG&E). 2011. Final License Application Yuba-Bear Hydroelectric Project, FERC No. 2266, and Drum-Spaulding Project, FERC No. 2310.
- Noble, M.D. 2012. Learning More from Ground Stone Assemblages: Results from a Northern California Study. Proceedings of the Society for California Archaeology 26:40-44.
- Office of Environmental Health and Hazard Assessment (OEHHA). 2009. Safe Eating Guidelines for Fish from Camp Far West Reservoir. Updated on March 18, 2009. http://www.oehha.ca.gov/fish/so_cal/campfarwest.html
- Olsen, W.H. and F.H. Riddell. 1963. Salvage of the Rio Oso Site, Yuba County, California. California State Department of Parks and Recreation, Archaeological Resources Section Report 6. Sacramento, California.
- Pacific Fishery Management Council (PFMC). 2014. Appendix A to the Pacific Coast Salmon Fishery Management Plan As Modified by Amendment 18 to the Pacific Coast Salmon Plan. Identification and Description of Essential Fish Habitat, Adverse Impacts, and Recommended Conservation Measures for Salmon. September 2014.
- Pacific Gas and Electric, Piedmont Geosciences, Inc. (PG&E, Piedmont). 2003. Regional geology, seismicity, and general ground motion considerations for the Drum/Spaulding Hydroelectric System. Prepared for the Hydro Generation Department of PG&E, July 31, 2003. 75 pp.
- Pagenhart, T. 1969. Water Use in the Yuba and Bear River Basins, California. Doctoral Dissertation for the University of California, Berkeley.
- Parker, P.L. and T.F. King. 1998. Guidelines for Evaluating and Documenting Traditional Cultural Properties. National Register Bulletin 38. U.S. Department of the Interior, National Park Service. Washington, D.C.

- Pastron, A.G., M.R. Walsh, and C.W. Clewelow, Jr. 1990. Archaeological and Ethnohistoric Investigations at CA-NEV-194, Near Rough and Ready, Nevada County, California. Coyote Press Archives of California Prehistory No. 31, Salinas, California.
- Payen, L.A. 1966. Prehistoric rock Art in the Northern Sierra Nevada, California. M.A. Thesis, Department of Anthropology. Sacramento, California.
- Peak, A.S. and Associates Consulting Archaeology. 1977. Cultural Resource Assessment of the Proposed Sharon Oaks Subdivision, Nevada County, California. Ann S. Peak & Associates. Fair Oaks, California. (IDAR id: 167844)
- Pelletier, L., M. Garneau and A. Tremblay. 2009. CO2 and CH4 ecosystem exchange from peatlands: Eastmain-1 hydroelectric project, Quebec, Canada. Verhandlungen des Internationalen Verein Limnologie. 30:6:862-5.
- Peterson, R.M. 1977. A Case study of a Northern Californian Indian Tribe: Cultural Change to 1860. R and E Research Associates. Reed and Eterovich. Saratoga, California.
- Pittman, R. 1995. Roadside History of California. Mountain Press Publishing Company. Missoula, MT.



- 2004. Placer County Natural Resources Report. A scientific assessment of watershed, ecosystems and species of the Phase I Planning Area. Prepared by Jones & Stokes April 2004. 89 pp.
 Platenkamp, G. A. 1998. Patterns of vernal pool biodiversity at Beale Air Force Base. Pages
- 151-160 *in*: C. W. Witham, E. T. Bauder, D. Belk, W. R. Ferren, Jr., and R. Ornduff, editors. Ecology, conservation, and management of vernal pool ecosystems proceedings from a 1996 conference. California Native Plant Society. Sacramento, California. 285 pages.
- Powers, S. 1976. [1877]. Tribes of California. Contributions to North American Ethnology 3. U.S. Geological and Geographical Survey of the Rocky Mountain Region, Washington. Reprinted by the University of California Press, Berkeley.
- Public Policy Institute of California. 2007. Envisioning Futures for the Sacramento-San Joaquin Delta. Prepared by Lund, J., E. Hanak, W. Fleenor, R. Sowitt, J. Mount, and P. Moyle.
- Quest, J.B. 2014. Images of America: Beale Air Force Base During the Cold War. Arcadia Publishing, Charleston, South Carolina.

- Raleigh, R.F., T. Hickman, R.C. Solomon, and P.C. Nelson. 1984. Habitat Suitability Information: Rainbow Trout. Department of Interior, U.S. Fish and Wildlife Service, Washington, D. C. FWS/OBS-82/10.60.
- Raleigh, R.F., W.J. Miller and P.C. Nelson. 1986. Habitat suitability index models and instream flow suitability curves: Chinook salmon. U.S. Fish Wild. Serv. Biol. Rep. 82 (10.122), 64 pp.
- Ramsey Ford, D., K. Palmer, K. Tippett, S.S. Flint, M. Madson, S. Baxter, K. Anderson, C. Blount, and T. Garlinghouse. 2014. Cultural Resources Inventory, National Register of Historic Places Evaluations, and Finding of Effect for the Yuba River Development Project Relicensing, Nevada, Yuba, and Sierra counties, California (FERC No. 2246). Prepared by HDR Engineering Inc. with Environmental Science Associates and Albion Environmental, Inc. Prepared for Yuba County Water Agency. Marysville, California.
- Ramsey Ford, D., M. Behrend, K. Tippett, M. Madson, C. Blount, and T. Garlinghouse. 2015. Addendum Cultural Resources Inventory for the Yuba River Development Project Relicensing, Nevada, Sierra, and Yuba counties, California (FERC No. 2246). HDR. Sacramento, CA.
- Randall, P.J. 1997. Distribution and ecology of fish and frogs in tributaries to the South Fork Yuba River. Masters thesis. Shields Library Microcopy Collection LD781.D5j 1997 R368 MASTERS.
- Rathbun, G. B., N. J. Scott, and T. G. Murphey. 2002. Terrestrial habitat use by Pacific pond turtles in a Mediterranean climate. The Southwestern Naturalist 47:225-235.
- Reese, D.A. Undated. Western pond turtle survey techniques. 12pp.
- Reese, D. A. and H.H. Welsh. 1997. Use of terrestrial habitat by western pond turtles, Clemmys marmorata: implications for management. pp. 352-357, In: Proceedings: Conservation, Restoration, and Management of Tortoises and Turtles. New York Turtle and Tortoise Society.
- Regional Mark Information System Database [online database] (RMIS). 2015. Continuously since 1977. Portland (OR): Regional Mark Processing Center, Pacific States Marine Fisheries Commission. URL http://www.rmpc.org/ Accessed: October 2015.
- Reiser, D.W. and T.C. Bjornn. 1979. Habitat requirements of anadromous salmonids. [In] Influence of forest and rangeland management on anadromous fish habitat in the western United States and Canada. USDA, Forest Service, General Technical Report. PNW-96.
- Reynolds, F.L., Mills, T.J. Benthin R., Low A. 1993. Restoring Central Valley streams; a plan for action. Sacramento, CA: California Department of Fish and Game. 129p.

- Rich, A.A. 1987. Establishing temperatures witch optimize growth and survival of the anadromous fishery resources of the lower American River. Prepared for McDonough, Holland and Allen. Sacramento, California. 25 pp.
- Riddell, F.A. 1993. Intersite Spatial Considerations: Native Californian Villages. In There Grows a Green Tree: Papers in Honor of David A. Fredrickson, Edited by G. White, P. Mikkelsen, W.R. Hildebrandt, and M.E. Basgall, pp. 91-105. Center for Archaeological Research at Davis Publication No. 11, Davis, California.
- Ritter, E.W. 1970a. The archaeology of 4-Pla-101, the Spring Garden Ravine site. In E.W. Ritter, ed., Archaeological investigations in the Auburn Reservoir area, Phase II-III: 270-538. Report to the National Park Service. San Francisco.
- ______. 1970b. Northern Sierra foothill archaeology: Culture history and culture process. University of California, Davis, Center for Archaeological Research at Davis, Publications 2:171-184.
- Ritter, E.W. and R.G. Matson. 1972. Form categories, cluster analysis, and multidimensional scaling: A case study of projectile points. Southwestern Lore 37(4):102-116.
- Robinson, W.W. 1948. Land in California: The Story of Mission Lands, Ranchos, Squatters, Mining Claims, Railroad Grants, Land Scrip, Homesteads. University of California Press. Berkeley, California.
- Rogers, T.H., and J.W. Williams. 1974. Potential seismic hazards in Santa Clara County, California: California Department of Conservation, Division of Mines and Geology Special Report 107, prepared in cooperation with the Santa Clara County Planning Department, 39 p.(*)James, L.A. 1988. Historical transport and storage of hydraulic mining sediment in the Bear River, California. University of Wisconsin Madison. 284 pp.
- Rolen, C.A. 1978. An Intensive Archaeological Survey for Tentative Parcel Maps Number 6.60 and 6.67 in Yuba County, California. Prepared for A Draft Environmental Impact Report for Mr. Henry Glasser. One file at North Central Information Center.
- Rondeau, M. F., and J. W. Dougherty. 2009. The Twain Harte Fluted Point. Current Research in the Pleistocene 26:112-113.
- Rondeau, M.F., J. Cassidy, and T.L. Jones. 2007. Colonization Technologies: Fluted Points and San Clemente Island Woodworking/Microblade Complex. In California Prehistory: Colonization, Culture, and Complexity, edited by T.L. Jones and K.A. Klar, pp. 63-70. AltaMira Press, Lanham, Maryland.
- Rosenthal, J. S. 2002. Projectile Point Typology and Chronology in the North Central Nevada. North American Archaeologist 23:157-183.

- ______. 2011a. Chapter 2. Projectile Point Typology and Chronology in the North-Central Sierra. In A New Frame of Reference: Prehistoric Cultural Chronology and Ecology in the Notrth-Central Sierra Nevada, edited by J.S. Rosenthal, pp. 17-36. Center for Archaeological Research at Davis Publication No. 16. Davis, California.
- ______. 2011b. Chapter 3. Building a New Chronological Framework for the West-Central Sierra Nevada. In A New Frame of Reference: Prehistoric Cultural Chronology and Ecology in the Notrth-Central Sierra Nevada, edited by J.S. Rosenthal, pp. 37-66. Center for Archaeological Research at Davis Publication No. 16, Davis, California.
- Rosenthal, J. S., G. G. White, and M. Q. Sutton. 2007. The Central Valley: A View from the Catbird's Seat. In California Prehistory: Colonization, Culture, and Complexity, Edited by Terry L. Jones and Kathryn A. Klar, pp. 147-163. AltaMira Press. Landham, Maryland.
- Sacramento River Watershed Program (SRWP). 2015. Bear River Setback Levee Project. http://www.sacriver.org/aboutwatershed/roadmap/projects/bear-river-setback-levee-project. Accessed July 25, 2015.
- ______. 2010. A Roadmap to Watershed Management. http://www.sacriver.org/files/documents/roadmap/report/American_BearRiver.pdf. Accessed July 25, 2015.
- Saiki, M.K.; Martin, B.A., May, T.W. and Alpers, C.N. 2010. "Mercury concentrations in fish from a Sierra Nevada foothill reservoir located downstream from historic gold-mining operations". USGS Staff -- Published Research. Paper 477. http://digitalcommons.unl.edu/usgsstaffpub/477
- San Francisco Estuary Institute (SFEI). 2014. Practical Guidebook to the Control of Invasive Aquatic and Wetland Plants of the San Francisco Bay-Delta Region Website. Available online: http://www.sfei.org/nis/index.html>
- Schwartz, D.P., F.H. Swan, R.E. Harpster, T.H. Rogers, and D.E. Hitchcock. 1977. Surface faulting potential: Earthquake Evaluation Studies of the Auburn Dam Area, Volume 2. Report by Woodward-Clyde Consultants to the U.S. Bureau of Reclamation, Denver; 135 p. plus appendices, as cited in Pacific Gas and Electric, Piedmont Geosciences, Inc. 2003
- Schweickert, R.A., N.L. Bogen, G.H. Birty, R.E. Hanson, and C. Merguerian. 1984. Timing and structural expression of the Nevadan Orogeny, Sierra Nevada, California. GSA Bulletin v. 95; no.8; p. 967-979.
- Seltenrich, C. and A. Pool. 2002. A standardized approach for habitat assessments and visual encounter surveys for the foothill yellow-legged frog (*Rana boylii*). Pacific Gas and Electric Company.

- Shaffer, H. B., G. M. Fellers, S. Randal Voss, J. C. Olive and G. B. Pauly. 2004. Species boundaries, phylogeography and conservation genetics of the red-legged frog (*Rana aurora/draytonii*) complex. Molecular Ecology 13: 2667-2677.
- Shapovalov, L. and A.C. Taft. 1954. The life histories of the steelhead Rainbow trout (*Salmo gairdneri gairdneri*) and silver salmon (*Oncorhynchus kisutch*) with special reference to Waddell Creek, California, and recommendations regarding their management. DFG Bulletin No. 98.
- Shilling, F. and E. Girvetz. 2003. Bear River Watershed Disturbance Inventory and Spatial Data Encyclopedia. Department of Environmental Science and Policy. University of California, Davis. Bear River CRMP Group and Nevada County RCD Resource Conservation District. August 22, 2003.
- Sierra Nevada Ecosystem Project (SNEP). 1997. Sierra Nevada Ecosystems. Status of the Sierra Nevada The Sierra Nevada Ecosystem Project, Volume I Chapter 1:1-16. Don C. Erman, General Editor, and the SNEP Team. US Geological Survey Digital Data Series DDS-43.
- Slotton, D. G., S. M. Ayers, J. E. Reuter, and C. R. Goldman. 1995. Gold mining impacts on food chain mercury in northwestern Sierra Nevada streams. Technical Completion Report for the University of California Water Resources Center, Project W-816, August 1995.
- Snow, N.P. and G. Witmer. 2010. American Bullfrogs as Invasive Species: A Review of the Introduction, Subsequent Problems, Management Options, and Future Directions. Proceeds of the 24th Vertebrate Pest Conference. University of California, Davis. Available online: http://naldc.nal.usda.gov/download/49725/PDF>.
- South Sutter Water District (SSWD). 2003. South Sutter Water District Water Management Plan. Trowbridge, California.
- ______. 1980. Camp Far West Dam and Reservoir Water Power Project No. 2997. Application for license before the Federal Energy Regulatory Commission.
- State of California Employment Development Department (EDD). 2015a. Local Area Profile: Placer, Yuba, and Nevada Counties. Available online: http://www.labormarketinfo.edd.ca.gov/cgi/databrowsing/localAreaProQSSelection.asp ?menuChoice=localAreaPro&selectedindex=>. Accessed July 16, 2015. State of California Employment Development Department, Sacramento, CA.
- ______. 2015b. Industry Employment and Labor Force by Annual Average. Available online: http://www.labormarketinfo.edd.ca.gov/data/employment-by-industry.html>. Accessed July 28, 2015. State of California Employment Development Department, Sacramento, CA.

- _____. 2013. LMI for Nevada County, California. Available online: http://www.labormarketinfo.edd.ca.gov/county/nevada.html>. Accessed May 13, 2013. Last updated 2013. Sacramento, CA.
- State of California, Office of Historic Preservation (OHP). 2015. California Historic Landmarks by County-Yuba. Available online: http://ohp.parks.ca.gov/?page_id=21537> Accessed: August 25, 2015.
- State Water Resources Control Board (SWRCB). 2013. SWAMP Perennial Stream Assessment. Data accessed from CEDEN on September 23, 2015.
- ______. 2012. 2012 Clean Water Act Section 303(d) List of Water Quality Limited Segments. http://www.waterboards.ca.gov/water_issues/programs/tmdl/integrated2012.shtml>
- _____. 2011. SWAMP Perennial Stream Assessment. Data accessed from CEDEN on September 23, 2015.
- ______. 2010. 2010 Clean Water Act Section 303(d) List of Water Quality Limited Segments. http://www.waterboards.ca.gov/water_issues/programs/tmdl/integrated2010.shtml>
- ______. 2005. Irrigated Lands Regulatory Program. Data accessed from CDEN on August 24, 2015.
- Stebbins, R.C. 1985. A Field Guide to Western Reptiles and Amphibians. Second edition. Houghton Mifflin Company. Boston, Massachusetts.
- Storm, D. J. 1979. Archeological Investigations in Southeast Yuba County Near Camp Far West Reservoir, Bear River. Prepared for Walter H. Schwafel, Henry Glasser, and S. H. Rowley. On File at the North Central Information Center, Sacramento, California.
- Sugnet, P. 1993. Preliminary compilation of documented distribution, fairy shrimp and tadpole shrimp proposed for listing. Sugnet and Associates. Sacramento, California. 10 pages.
- Surpless, B.E., D.F. Stockli, T.A. Dumitru, E.L. Miller, and K.A. Farley. 2000. Post-15 Ma westward structural and therma encroachment of Basin and Range type extension into the northern Sierra Nevada: GSA Abstracts with Programs, v.32, no. 7, p. A43, as cited in Pacific Gas and Electric, Piedmont Geosciences, Inc. 2003.
- Swales, S., R. B. Lauzier, and C. D. Levings. 1986. Winter habitat preferences of juvenile salmonids in two interior rivers in British Columbia. Canadian Journal of Zoology 64:1506-1514.
- SWRI. 2002. Implementation Plan for Lower Yuba River: Anadromous Fish Habitat Restoration (Draft Unpublished Report).

- Sycamore Associates. 2013a. Biological Assessment: Camp Far West Reservoir Project. FERC No. P-2997. Sacramento, CA.
- ______. 2013b. Jurisdictional Delineation Report for the Camp Far West Reservoir Project. Sacramento, CA.
- Syrdahl, R.L. 1993. Distribution patterns of some macroivertebrates in a series of vernal pools at the Vina Plains Preserve, Tehama County, California. M.S. Thesis, California State University Chico. Chico, CA.
- Tahoe Environmental Research Center (TERC). University of California, Davis. 2008. Aquatic Invasive Species. Available online: http://terc.ucdavis.edu/research/ais/asian-clam.html>. Accessed July 27, Last updated: May 12, 2015. Davis, CA.
- Tatarian, P., and G. Tatarian. 2010. Chytrid infection of Rana draytonii in the Sierra Nevada, California, USA. Herpetological Review 41:325–327.
- Taylor, T. L., P. B. Moyle, and D. G. Price. 1982. Fishes of Clear Lake Basin. Univ. Calif. Publ. Zool. 115: 171-224
- Three Rivers Levee Improvement Authority. 2006. Habitat Mitigation and Monitoring Plan for the Feather-Bear-WPIC Levee Improvements Project. May 2006.
- Tuttle, M. D. and D. A. R. Taylor. 1998. Bats and Mines. Resource Publication No. 3 revised. Bat Conservation International. Austin, Texas. 50 pp.
- Uldall, H.J. and W. Shipley. 1966. Nisenan Texts and Dictionary. University of California Press, Berkeley. UCPL 46.
- United States Department of Agriculture, Forest Service (Forest Service). 2014. Existing Vegetation CalVeg. Accessed July 10, 2015. Last updated May 20, 2015. USDA Forest Service, Pacific Southwest Region.
- _____. 2013. Invasive Species Program- Species Profiles. Available online: http://www.fs.fed.us/invasivespecies/speciesprofiles/index.shtml >. Accessed July 27, 2015. Last updated December 16, 2013.
- ______. 2002. South Yuba Watershed Assessment. USDA Forest Service. Tahoe National Forest. Nevada City Ranger District.
- United States Department of Agriculture Forest Service (Forest Service) Tahoe National Forest (TNF). 1975-2001. Stream Surveys and Stream Condition Inventories for Streams and Creeks in the Tahoe National Forest.

- United States Department of Agriculture, Natural Resources Conservation Service (NRCS). 2015. California State-listed Noxious Weeds. Available online: http://plants.usda.gov/java/noxious?rptType=State&statefips=06>. Accessed July 2, 2015. United States Department of Agriculture, Natural Resources Conservation Service, Davis, CA.
- United States Department of Commerce National Marine Fisheries Service (NMFS). 2014. Recovery Plan for the Evolutionarily Significant Units of Sacramento River Winter-run Chinook Salmon and Central Valley Spring-run Chinook Salmon, and the Distinct Population Segment of Central Valley Steelhead. National Marine Fisheries Service, Southwest Regional Office, Sacramento, California. July 2014.
- United States Department of Commerce, United States Census Bureau (U.S. Census Bureau). 2015. State and County QuickFacts: Placer, Yuba and Sierra Counties. Available online: http://quickfacts.census.gov/qfd/states/06000.html >. Accessed on July 16, 2015. U.S. Bureau of the Census, Washington, D.C.
- ______. 2013. ACS Demographic and Housing Estimates. Available online: < http://factfinder.census.gov/faces/nav/jsf/pages/index.xhtml>. Accessed July 28, 2015. U.S. Bureau of the Census, Washington, D.C.
- ______. 2010. American Fact Finder: 2010 Census. Available online: http://factfinder.census.gov/faces/nav/jsf/pages/index.xhtml>. Accessed on July 16, 2015. U.S. Bureau of the Census, Washington, D.C.
- _____. 1990. United States Census 1990. Available online: http://www.census.gov/prod/cen1990/cph2/cph-2-6.pdf>. Accessed on July 29, 2015. U.S. Bureau of the Census, Washington, D.C.
- United States Department of the Interior, Bureau of Land Management (BLM). 2015. Geographical Information Systems Database. El Dorado Hills, CA.
- United States Department of the Interior, Bureau of Land Management (BLM) and United States Fish and Wildlife Service (USFWS). 2009. Conservation assessment of western pond turtle in Oregon (*Actinemys marmorata*).
- United States Department of the Interior, Bureau of Reclamation (Reclamation). 2004. Long-Term Central Valley Project Operations Criteria and Plan (CVPOCAP) Biological Assessment. Department of the Interior.
- United States Department of the Interior, National Park Service (NPS). 2015. California National Historic Trail. Available online: http://www.nps.gov/cali/planyourvisit/basicinfo.htm>. Accessed: July 22, 2015. Last updated: July 22, 2015. Washington, D.C.

http://www.fws.gov/lodi/afrp/ws_projects.cfm?code=BEARR. Accessed July 25, 2015.

2013b. Species Fact Sheet: Western Yellow-billed Cuckoo. South West Learning. Available online: http://www.fws.gov/sacramento/outreach/Public-
<u>Advisories/WesternYellow-BilledCuckoo/docs/WYBC-factsheet-southwestlearning.pdf</u> >. Accessed: August 10, 2015.
2011. Bay Delta Rapid Response Plan for Dreissenid Mussels. Developed for the California Department of Fish and Game. Sacramento, CA
2010a. National Wetlands Inventory: Wetlands Code Interpreter. Available online: http://www.fws.gov/wetlands/Data/Wetland-Codes.html >. Accessed August 27, 2015. Last updated: March 11, 2010.
2010b. Species Account: Hartweg's Golden Sunburst. Available online: http://www.fws.gov/sacramento/es_species/Accounts/Plants/Documents/Hartwegs_golden_sunburst.pdf >. Accessed: July 1, 2015. Sacramento, CA.
2008. Birds of Conservation Concern 2008. United States Department of Interior, Fish and Wildlife Service, Division of Migratory Bird Management, Arlington, Virginia. 85 pp. [Online version available at http://www.fws.gov/migratorybirds/pdf/grants/BirdsofConservationConcern2008.pdf >]
2006. 5-Year Review: Giant Garter Snake. Available online: http://www.fws.gov/cno/es/giant%20garter%20snake%205-year%20review.FINAL.pdf >. Accessed July 15, 2015. Sacramento, CA.
2005a. Recovery Plan for Vernal Pool Ecosystems of California and Southern Oregon. Portland, OR.
2005b. Revised guidance on site assessments and field surveys for California red-legged frog. August 2005.
2003a. Endangered and Threatened Species; Notice of 29 Remanded Determination of Status for the Sacramento Splittail (<i>Pogonichthys macrolepidotus</i>). 30 Federal Register 68(183): 55139-55166. September 22, 2003.
2003b. Species fact Sheet: Sacramento Splittail (<i>Pogonichthys macrolepidotus</i>). US Fish and Wildlife Service, Sacramento District.
2002. Recovery Plan for the California Red-legged Frog (<i>Rana aurora draytonii</i>). Portland, Oregon. May 2002.
2000. Critical Habitat Designated for California Red-Legged Frog. Available online: http://www.fws.gov/pacific/news/2001/2001-43.htm >. Accessed: August 17, 2015. Sacramento, CA.

Last updated: June 26, 2014.

South Sutter Water District

- ______. 2014b. Nonindigenous Aquatic Species- zebra mussel (*Dreissena polymorpha*)
 FactSheet. Available online:
 <<u>http://nas.er.usgs.gov/queries/FactSheet.aspx?speciesID=5</u>>. Accessed July 27, 2015.
 Last updated: June 26, 2014.
- ______. 2014c. Nonindigenous Aquatic Species- Asian clam (*Corbicula fluminea*) FactSheet. Available online: <<u>http://nas.er.usgs.gov/queries/factsheet.aspx?speciesid=92</u>>. Accessed July 27, 2015. Last updated: June 26, 2014.
- University of California, Davis (UC Davis). 2009. California Fish Species. UC Davis Cooperative Extension Unit, California Fish Web Site. http://calfish.ucdavis.edu/species/?uid=84&ds=241 Accessed June 2009.
- Unruh, J.R. 1991. The uplift of the Sierra Nevada and implications for Late Cenozoic epeirogeny in the western Cordillern. Geol. Soc. America Bull., v. 103, n. 12, p. 1395-1404, as cited in Pacific Gas and Electric, Piedmont Geosciences, Inc. 2003
- Van Wagner, T. 1996. Selected life history and ecological aspects of a population of foothill yellow-legged frogs (*Rana boylii*) from Clear Creek, Nevada City, California. M.S. thesis. California State University, Chico. 143pp.
- Voegelin, E. 1942. Cultural element distributions XX: Northeast California. University of California Anthropological Records 7(2):47–252.
- Waechter, S.A. 2002. Part 8. On the Cutting Edge: Basalt Toolstone Sourcing and Distribution in Northeastern California and Northwestern Nevada. In Boundary Lands: Archaeological Investigations along the California-Great Basin Interface, Edited by K.R. McGuire, pp. 105-117. Nevada State Museum Anthropological Papers No. 24, Carson City.
- Waechter, S. A., and W. W. Bloomer. 2009. Tahoe Reach Revisited: The Latest Pleistocene/Early Holocene in the Tahoe Sierra. SCA Proceedings 22:1-8.
- Wakabayashi, J. and T.L. Sawyer. 2001. Stream incision, tectonics, uplift, and evolution of topography of the Sierra Nevada, California. Journal of Geology, Vol. 109, p. 539-562.
- Ward, B. R., and P. A. Slaney. 1988. Life history and smolt-to-adult survival of Keogh River steelhead trout (*Salmo gairdneri*) and the relationship to smolt size. Can. J. Fish. Aquat. Sci. 45:1110-1122.
- Waring, C.A. 1919. Placer County, in Hamilton, F., ed., Mines and Mineral Resources of Portions of California: Report number 15 of the State Mineralogist, part 3, chap. 2, p. 327–8.
- Water Education Foundation (WEF). 2006. A Briefing on California Water Issues. Available at http://www.watereducation.org/>. Accessed in June 2015.

- West, J. G., W. Woolfenden, J. A. Wanket, and R. S. Anderson. 2007. Late Pleistocene and Holocene Environments. Pp. 11-34 in California Prehistory: Colonization, Culture and Complexity. Editors Terry L. Jones and Kathryn A. Klar. AltaMira Press, Lanham, MD.
- Western Regional Climate Center (WRCC). 2009. Stations 045385. Historical climate data. http://www.wrcc.dri.edu/summary/climsmnca.html.
- Wildland Resources Center. 1996. Sierra Nevada Ecosystem Project Final Report to Congress: Status of the Sierra Nevada, Volume 3. University of California, Center for Water and Wildland Resources. University of Minnesota original publisher.
- Wilson, N.L. 1972. Notes on Traditional Foothill Nisenan Food Technology. Center for Archaeological Research at Davis Publication Number 3, pp. 32-38.
- Wilson, N.L. and A.H. Towne. 1978. Nisenan. In Handbook of North American Indians, Vol. 8, California. Smithsonian Institution, Washington, D.C. pp. 387-397.
- Wood Rodgers, Inc. 2008. Topographic Site Plan for Camp Far West. Prepared for South Sutter Water District in February 2008.
- Work, John. 1945. Fur Brigade to the Bonaventura: John Work's California expedition, 1832-1833, for the Hudson's Bay Company. California Historical Society.
- Yardas D. and A. Eberhart. 2005. Awakening the Bear: Assessing Flow Improvement Needs and Opportunities in Northern California's Bear River Problemshed. Environmental Defense. Oakland, CA.
- Yoshiyama, R. M., E. R. Gerstung, F. W. Fisher, and P. B. Moyle. 2001. Historical and Present Distribution of Chinook Salmon in the Central Valley Drainage of California. In Contributions to the Biology of Central Valley Salmonids, California Fish and Game, Bulletin 179, Volume 1. Salmonid Symposium, Bodega Bay, California. October 22-24, 1997, Randall Brown, editor.
- Yuba County. 2015. Information Technology Division. Geographical Information System Web Portal. Marysville, CA. 2010a. Yuba County Code of Ordinances, Chapter 8.51 - Camp Far West Lake. Marysville, California. Adopted August 24, 2010. 2010b. Ordinance. Yuba County Zoning Available online: http://www.co.yuba.ca.us/departments/bos/documents/ordinance/titlexii.pdf>. Accessed July 29, 2015. Last updated: January 10, 2010. 2010c. Noise Ordinance. Available online: http://www.co.yuba.ca.us/departments/BOS/documents/ordinance/titleviii.pdf>.

Accessed: June 16, 2015. Last updated: August 2010. Yuba County, Marysville, CA.

J	
2008. Yuba County Parks Master Plan. Marysville, California.	
2005. Yuba County Zoning Map. Available online: http://gis.co.yuba.ca.us/images/maps/ZoningMap.pdf >. Accessed July 2, 2015. I updated March 14, 2005. Marysville, CA.	< Last
1996. Yuba County General Plan. Marysville, California.	
1994. Yuba County General Plan: Section Eight Existing Land Use. Available Online http://www.co.yuba.ca.us/departments/community%20development/planning/documes/General%20Plan/1996/Volume%20I/Section%208%20-%20Existing%20Land%20Use.pdf >. Accessed: July 29, 2015. Yuba County, CA.	
Yuba County Water Agency (YCWA), California Department of Water Resources (CDWR), Bureau of Reclamation (BOR). 2007. Draft Environmental Imp Report/Environmental Impact Statement for the Proposed Lower Yuba River Acce Prepared by HDR SWRI. June 2007.	pact
Yuba River Management Team (RMT). 2013. Aquatic Resources of the Lower Yuba River Past, Present & Future, Yuba Accord Monitoring and Evaluation Program, Draft Inte Report. April 2013.	
2010. Lower Yuba River Accord Monitoring and Evaluation Program. Draft. June 2010.	28,
Zeiner, D.C., W.F. Laudenslayer, Jr., K.E. Mayer, and M. White. 1988. California's Wildl Guide to the California Statewide Wildlife Habitat Relationships System. State	

- California, The Resources Agency, Department of Fish and Game. Sacramento, CA.
- Zweifel, R.G. 1955. Ecology, distribution and systematics of frogs of the Rana boylei group. University of California Publications in Zoologoy 54(4): 207-292.

South Sutter Water District Camp Far West Hydroelectric Project FERC Project No. 2997

Page Left Blank